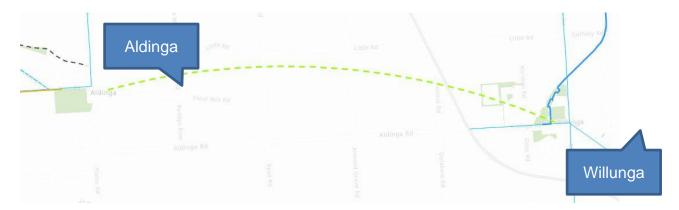
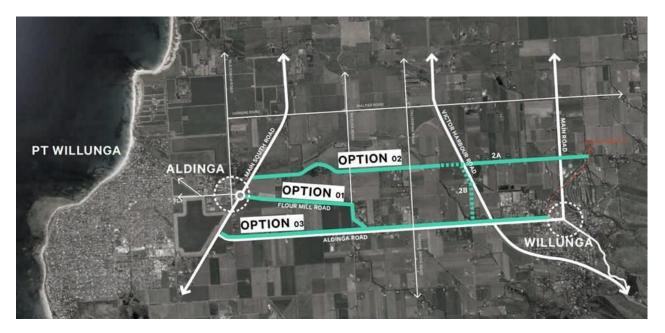
Project Update Aldinga-Willunga Cycleway

The Trails and Cycling Strategic Management Plan sets our service level and identifies a major east/west network gap between Aldinga and Willunga.



The South Australian Government's Fund my Neighbourhood program enabled the community (individual and/or groups) to submit ideas/projects for funding up to \$150,000. Multiple requests for cycle links between Aldinga and Willunga were submitted for consideration. The City of Onkaparinga was supportive of this due to our TCSMP identifying a cycling gap between Aldinga and Willunga. Consequently, Council received \$150,000 external funding from the South Australian Government Fund my Neighbourhood program for the Aldinga-Willunga Cycleway.

Noting the multiple Fund my Neighbourhood submission for cycle links between Aldinga and Willunga, an Options Analysis investigating the following routes was undertaken.



The Options Analysis identified the following:

- All options cater to the target markets/groups in the TCSMP
- All options significantly exceed the external funding ranging from \$2.84M-\$6.14M
- Option 1 and Option 2B are the only options that provide direct cycling connections to the townships of Aldinga and Willunga
- Option 1 has an estimated construction cost of \$2.84M and is the cheapest of the options investigated. Option 1 is also \$2.85M cheaper than Option 2B

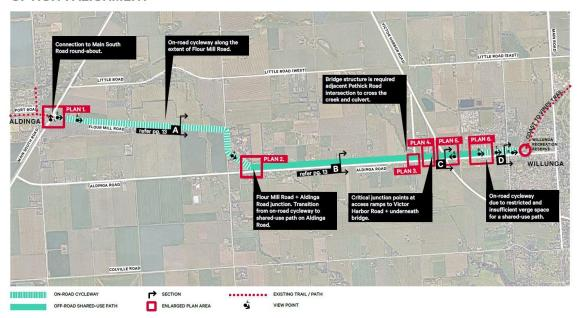
- In relation to the other options investigated:
 - Option 2A provides a connection to Aldinga in the west. The eastern connection however, is approx. 1.3km north of Willunga at the intersection of Gaffney Road and the Coast to Vines Trail and requires users to cross Victor Harbour Road and main Road, Willunga.
 - Option 3 provides a connection to Willunga in the east. However, it does not connect to the Aldinga in the west. The western section will also be impacted by the Main South Road duplication project and the future development of the Housing SA land

Option	Length	Estimated	TCSMP Target	Direct Connection	
		cost	Groups	Aldinga	Willunga
1	6.7 km	\$2.84 million	✓	✓	✓
2A	7.1 km	\$6.14 million	✓	✓	X
2B	7.4 km	\$5.69 million	✓	✓	✓
3	6.3 km	\$5.7 million	✓	Χ	✓

Consultation with the Department of Planning and Transport and internal stakeholders also identified Option 1 as the preferred.

Due to the above, and in accord with this and the South Australian Government Fund my Neighbourhood criteria, a design for the Aldinga Willunga cycleway has been developed.

OPTION 1 ALIGNMENT



This 6.7km cycling connection is one of the shortest cycling routes explored and provides a direct connection to Aldinga and Willunga and includes:

- On-Road cycling
 - Flour Mill Rd will provide on-road cycling via bike lanes
 - A transition point that will enable cyclists to transition between the on and off-road cycleway components.
- Off-road shared use path for pedestrians and cyclists
 - The northern Aldinga Road verge will include a separated off-road shared use path
 - The path will be set back from the road carriage way, thereby separating vehicles and path users
 - The path will connect to the existing Willunga footpath network

 Amendments / alterations to the Victor Harbor Road access ramps and area beneath the bridge to accommodate the off-road shared-use path will be required.

We are currently seeking the community's thoughts on this design.

It should be noted that currently there is no Federal, State and/or Council funding commitment(s) for the construction of the Aldinga – Willunga Cycleway, however we will continue to explore funding opportunities into the future.